399 Elmhurst Street • Hayward, CA 94544-1307 • (510) 670-5480 • www.acpwa.org

UNINCORPORATED ALAMEDA COUNTY BICYCLE AND PEDESTRIAN ADVISORY COMMITTEE Meeting Agenda

Thursday March 25, 2021, 6:00 p.m.

In observance of the Shelter-in-Place, this is a virtual meeting using the "Zoom Webinar" platform. Members of the Public wanting to attend this meeting and speak on an agenda item can find out how to do so by referencing to Alameda County Public Works Agency's teleconferencing guidelines posted on-line at:

At the noticed date and time listed above, the Zoom Webinar is accessible at this web address: https://zoom.us/s/95508878589

By phone only: (669) 900-6833 **Webinar ID#** 95508878589

ADA accommodation is available upon request by calling: (510) 605-6632.

- 1. Call to Order
- 2. Roll Call
- 3. Consent Items
 - a. Approve Action Minutes for BPAC Meeting on December 17, 2021
- 4. Presentations
 - a. Transportation Funding Update
 - b. Meekland Avenue Phase 2 Blossom Way, to East Lewelling Blvd.
 - Royal Avenue Sidewalk Improvements W. A St. to Perkins Dr.

5. Public Comment

Any member of the public may address the committee including providing suggestions for consideration on future agenda items.

6. Adjournment

Next Meeting – Thursday, June 24, 2021

UCBPAC 3/25/21 Item 3a



Daniel Woldesenbet, Ph.D., P.E., Director

399 Elmhurst Street • Hayward, CA 94544-1307 • (510) 670-5480 • www.acpwa.org

UNINCORPORATED ALAMEDA COUNTY BICYCLE AND PEDESTRIAN ADVISORY COMMITTEE Action Minutes

Thursday, December 17, 2020, 6:00 p.m.

1. Call to Order

Facilitator Rick Yeung, ACPWA Traffic Engineer shared the meeting agenda and called the meeting to order at 6:03 p.m.

2. Roll Call

Committee Members Present: David Berman, Sharon Bohoman, Chris Chandler, Chonita Chew, Bruce Dughi, Daniel Leary, Rebecca Stanek-Rykoff and Michael C. Williams

Committee Members Absent: Parvin Ahmadi, Rachel Factor, Carmen Lopez, Aaron Salas, Cindy Torres and Matt Wayne

Public Works Staff Present: Daniel Woldesenbet (Public Works Director), Art Carrera (Transportation Program Manager), Rick Yeung (Traffic Engineer), Amber Lo (Supervising Civil Engineer)

3. Consent Items

- a. Approve Action Minutes for BPAC Meeting on June 24, 2020
- b. Approve Action Minutes for BPAC Meeting on September 24, 2020

ACTION: It was Motion/Second (Dan/Chonita) to approve the Action Minutes from June and September. VOTE: (8 For/ 0 Against / 0 Abstain / 6 Absent)

4. Presentations

a. Overview Safe Routes to School Study by Rick Yeung

Public Comment

 Roy Taylor, Castro Valley resident, provided comments about the need to educate motorists.

b. Highway Safety Improvement Program Grants Application by Rick Yeung

Public Comment

- Dr. Ann Maris, Grove Way Neighborhood Association (GWNA) representative and Grove Way resident, provided comments about future meeting notification and being involved with future funding applications.
- Roy Taylor, Castro Valley resident, provided comments about the funding available under this program, use of traffic control devices to improve pedestrian safety and involvement with future funding applications.

c. East Lewelling Boulevard Corridor Improvement Project by Amber Lo

Public Comment

 Roy Taylor, Castro Valley resident, provided comments regarding protection for bicyclists and contacting the Hayward Area Recreation and Park District for information on connecting to existing trails and bike lanes.

5. Public Comments

 Roy Taylor, Castro Valley resident, provided comments regarding the organization and function of the UCBPAC Committee.

6. Adjournment

Rick adjourned the meeting at 7:32 p.m.



TRANSPORTATION FUNDING UPDATE

UNINCORPORATED ALAMEDA COUNTY
BICYCLE AND PEDESTRIAN ADVISORY COMMITTEE

MARCH 25, 2021

RICK YEUNG, P.E.
TRAFFIC ENGINEER





- ACTIVE TRANSPORTATION PROGRAM (ATP) GRANT
- RAPID RESPONSE GRANT PROGRAM (RRGP)
- COMPREHENSIVE INVESTMENT PLAN (CIP)
- TRANSPORTATION DEVELOPMENT ACT (TDA)
- SAFE ROUTES TO SCHOOLS MINI-GRANT PROGRAM (SR2S)

OUTLINE



ACTIVE TRANSPORTATION PROGRAM (ATP) • SUBMITTED 5 PROJECTS FOR CYCLE 5 ATP GRANTS:



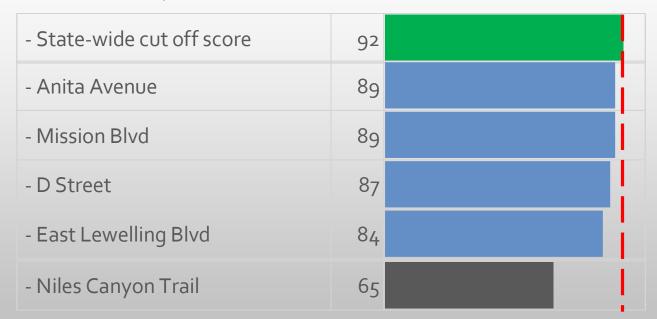
- TWO COMPONENTS:
 - STATEWIDE ATP PROGRAM
 STATE DEPARTMENT OF TRANSPORTATION (CALTRANS)
 - REGIONAL ATP PROGRAM
 METROPOLITAN TRANSPORTATION COMMISSION (MTC)



ACTIVE TRANSPORTATION PROGRAM (ATP)

STATE ATP

- OVER 450 APPLICATIONS SUBMITTED STATE-WIDE
- Approved / funded only 50 applications





ACTIVE TRANSPORTATION PROGRAM (ATP)

REGIONAL ATP PROGRAM

- 61 APPLICATIONS FROM DIFFERENT AREAS OF NINE BAY AREA COUNTIES
- 8 PROJECTS RECOMMENDED BY MTC STAFF TO RECEIVE FUNDING

Agency	Project	Score	
MTC	Richmond-San Rafael Bridge Shared Use Path	101	
ACPWA	East Lewelling Blvd Complete Street	100	•
Caltrans D4	Central Ave I-80 Undercrossing Bike / Ped	97	
Emeryville	40 th Street Bikeway and Ped Improvement	96	
Santa Rosa	US 101 Overcrossing for Bike / Ped	93	
SFCTA	Yerba Buena Island Multi-use Pathway	93	
San Mateo	Delaware Street Safe Route to School	93	
SFMTA	Folsom Streetscape	92	

• FUND AMOUNT: \$2,996,000

RECOMMENDATION TO BE ADOPTED BY THE METROPOLITAN TRANSPORTATION
 COMMISSION ON APRIL 28



RAPID RESPONSE GRANT PROGRAM (RRGP)

- RESPONSE TO COVID-19'S IMPACT TO LOCAL COMMUNITIES & BUSINESSES
- SUPPORTS QUICK-BUILD PROJECTS TO IMPROVE BIKE / PED ACCESSIBILITY TO LOCAL BUSINESSES
- RECEIVED \$40,000 MATCHING GRANT
- INSTALL BIKE ROUTE SIGNS AND "SHARROW" PAVEMENT MARKINGS:
 - ELGIN STREET (BART STATION TO EAST 14TH STREET)
 - DELANO STREET (ELGIN STREET TO ASHLAND AVENUE)
 - COELHO DRIVE / 159TH AVENUE (BART STATION TO EAST 14TH STREET)
 - HAMPTON ROAD (MEEKLAND AVENUE TO MISSION BLVD)
 - GROVE WAY (WESTERN BLVD TO MISSION BLVD)
- ROADWAYS ARE LISTED AS HIGH PRIORITY IN THE BIKE PED MASTER PLANS
- ESTIMATED COMPLETION DATE: JUNE 2021



2022 COMPREHENSIVE INVESTMENT PLAN CALL-FOR-PROJECT (CIP)

- ADMINISTERED BY ALAMEDA COUNTY TRANSPORTATION COMMISSION (ACTC)
- NEAR TERM STRATEGIC PLANNING DOCUMENT TO IDENTIFY
 CRITICAL TRANSPORTATION PROJECTS SUCH AS BIKE / PED SAFETY
 IMPROVEMENT OR TRANSIT IMPROVEMENT PROJECTS
- APPLICATIONS WERE DUE FEBRUARY 1, 2021 WITH PRIORITY
 GIVEN TO PROJECTS THAT ARE MOST-READY FOR IMPLEMENTATION
- SUBMITTED TWO APPLICATIONS:
 - East Lewelling Blvd Corridor Improvement
 - ANITA AVENUE SIDEWALK CONSTRUCTION
 - MISSION BLVD CORRIDOR IMPROVEMENT
- ACTC TO ANNOUNCE FUNDING RECOMMENDATION IN NEXT TWO MONTHS



TRANSPORTATION
DEVELOPMENT ACT
- ARTICLE 3
(TDA)

- Annual Local transportation funds for all 14 cities and unincorporated area of Alameda County to improve bike and ped safety
- \$221,000 AVAILABLE FOR UNINCORPORATED AREA FOR FY
 2021 2022
 - \$100,000 FOR PEDESTRIAN RAMP CONSTRUCTION
 - \$121,000 FOR ANITA AVENUE SIDEWALK PROJECT
- PROPOSED FUNDING ALLOCATION TO BE APPROVED BY THE METROPOLITAN TRANSPORTATION COMMISSION (MTC) IN FALL 2021



SAFE ROUTES TO SCHOOLS MINI-GRANT PROGRAM (SR2S)

- SMALL GRANT TO SUPPORT LOCAL PROJECTS TO IMPROVE SAFETY NEAR SCHOOLS
- \$136,000 AVAILABLE FOR UNINCORPORATED AREA
- SUBMITTED ROYAL AVENUE SIDEWALK PROJECT FOR FUNDING CONSIDERATION
- FUNDING RECOMMENDATION EXPECTED IN APRIL MAY 2021



NEXT STEPS

- ACTIVE TRANSPORTATION PROGRAM (ATP)
 - REGIONAL ATP RECOMMENDATIONS \$3M FORTHE EAST LEWELLING BLVD PROJECT
 - METROPOLITAN TRANSPORTATION COMMISSION TO ADOPT RECOMMENDATIONS ON APRIL 28, 2021
- RAPID RESPONSE GRANT PROGRAM (RRGP)
 - CLASS 3 BIKE ROUTE SIGNS AND PAVEMENT MARKINGS INSTALLATION TO BE COMPLETED BY END OF JUNE 2021
- COMPREHENSIVE INVESTMENT PLAN (CIP)
 - FUNDING RECOMMENDATION EXPECTED IN THE NEXT TWO MONTHS
- TRANSPORTATION DEVELOPMENT ACT ARTICLE 3 (TDA)
 - TDA PROJECTS TO BE APPROVED BY METROPOLITAN TRANSPORTATION COMMISSION IN FALL 2021
- SAFE ROUTE TO SCHOOLS MINI-GRANT
 - FUNDING RECOMMENDATION EXPECTED IN APRIL May 2021

UCBPAC 3/25/21 Item 4b

MEEKLAND AVE IMPROVEMENT PROJECT PH 2

BLOSSOM WAY TO E LEWELLING BLVD



UCBPAC MEETING THURSDAY, MARCH 25, 2021



PROJECT LIMITS



Meekland Ave – Blossom Way to E Lewelling Blvd

EXISTING CONDITIONS

- Varying County R/W width
- Gaps in existing sidewalk
- Discontinuous bike lane
- Inconsistent roadway cross section
- AC Transit Lines 34 and 93





PROJECT GOALS

- Provide a safe and functional multimodal corridor for all users
- Provide safe route to Colonial Acres Elementary School

PROJECT ELEMENTS

- Consistent roadway cross section with continuous concrete curb, gutter & sidewalk
- Wider Bridge (via replacement)
- Continuous Class II Bike Lanes
- Pavement Rehabilitation

PROJECT ELEMENTS


- Intersection Improvements (Bulb-outs, ADA ramps, high visibility crosswalks)
- Street Trees
- Green Infrastructure
- Storm Drain Modifications







PROPOSED BRIDGE BARRIER

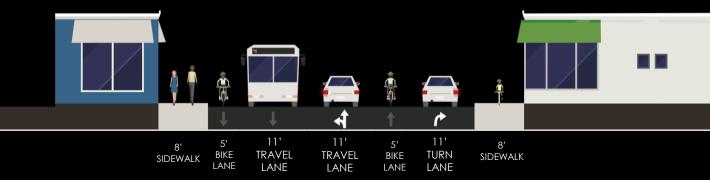


PROPOSED TYPICAL SECTION




Meekland Avenue

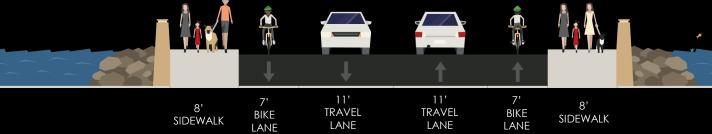
E. Lewelling to Bridge



PROPOSED TYPICAL SECTION

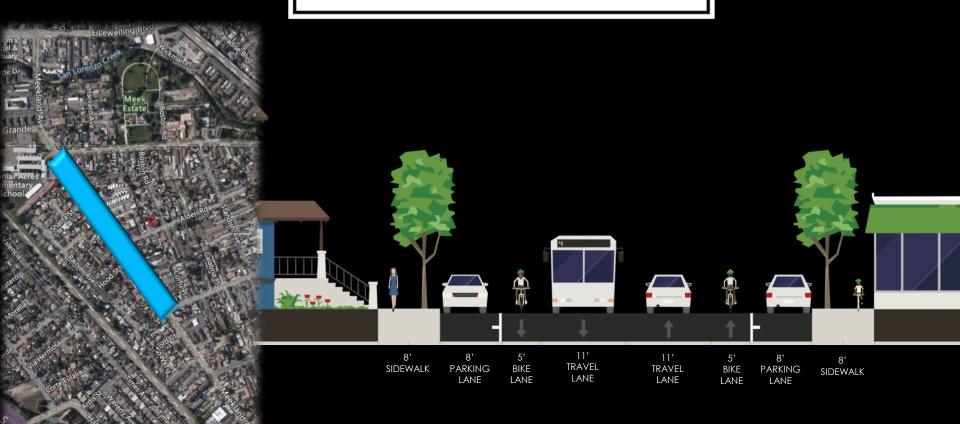
Meekland Avenue Bridge





PROPOSED TYPICAL SECTION

Meekland Avenue

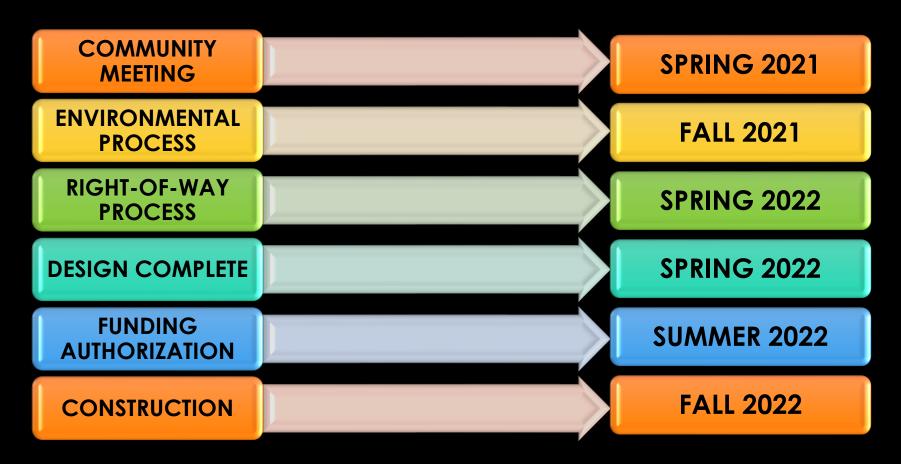


RIGHT-OF-WAY

- **Acquisition: 58 properties
- Permits to Enter: 102 properties
- Encroachments

*Acquisition is anticipated to consist of 2' wide strip for roadway widening

PROJECT SCHEDULE



ALL DATES SUBJECT TO CHANGE



UCBPAC 3/25/21 Item 4c

Sidewalk Improvements on Royal Avenue

From W. A Street to Perkins Drive

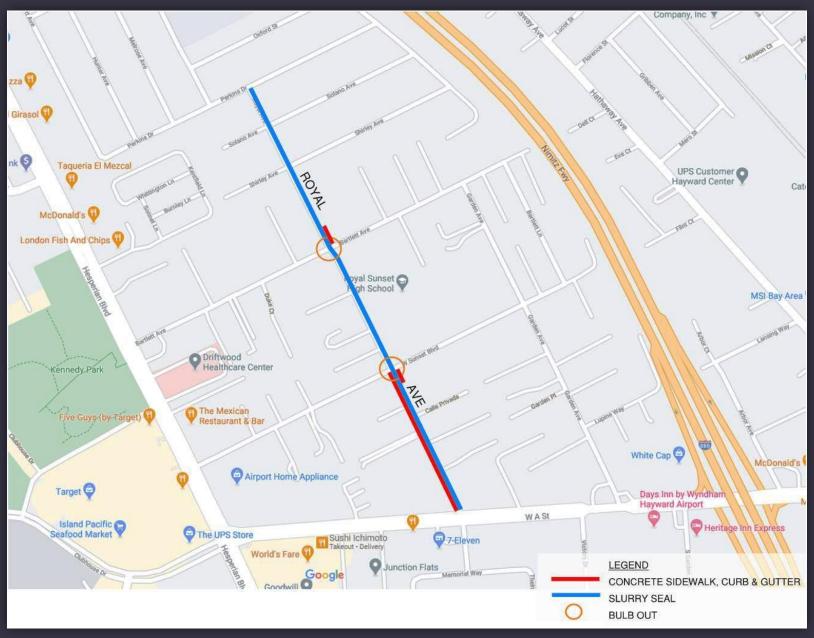


Thursday, March 25, 2021

View of Royal Avenue, looking north

UCBPAC Presentation






O Royal Avenue – W. A Street to Perkins Drive

Existing Conditions

- West side of roadway from W. A Street to W. Sunset Blvd:
 - Existing curb & gutter but no sidewalk
- Existing non-standard pedestrian ramps on Royal Ave intersections with W. Sunset Blvd, Bartlett Ave, Shirley Ave, Solano Ave, and Perkins Dr.



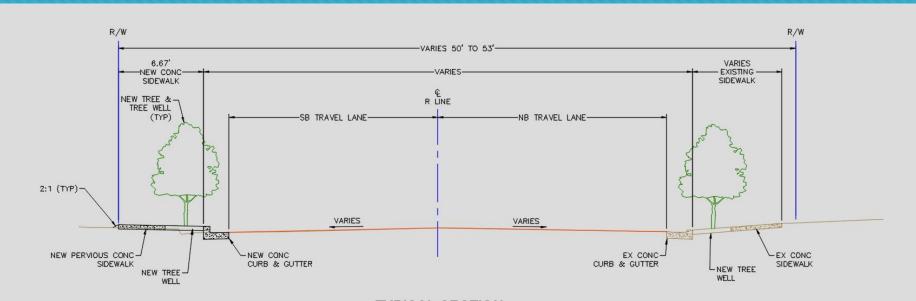
Scope of Project

- Reconstruct concrete curb & gutter and construct new pervious concrete sidewalk on the west side of Royal Ave from W. A St to W. Sunset Blvd
- Construct bulb-outs and pedestrian ramps on Royal Ave at intersections with W. Sunset Blvd and Bartlett Ave
- Replace non-standard pedestrian ramps on Royal Ave at intersections with Shirley Ave, Solano Ave, and Perkins Dr.
- Improve safety and walkability by providing continuous accessible sidewalk
- Apply slurry seal to Royal Ave pavement from W. A St to Perkins Dr.

Project Elements

- Continuous Americans with Disabilities Act pedestrian pathway
- Maintain on-street parking
- Street trees (from W. A St to W. Sunset Blvd on both sides of the roadway)
- Stormwater treatment
- Pavement rehabilitation

50'-53' Right of Way From W. A Street to W. Sunset Boulevard



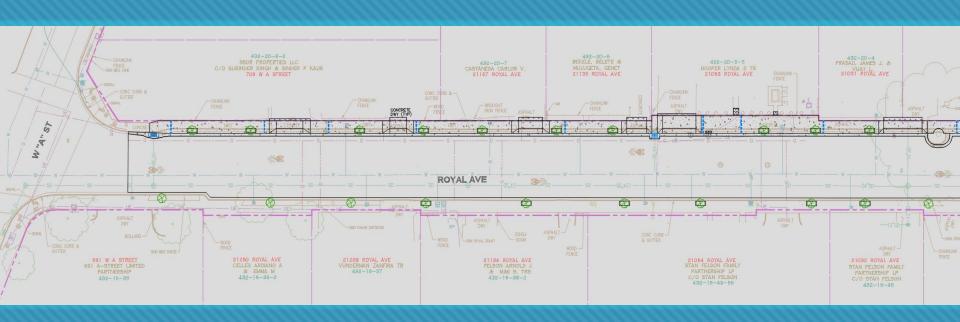
TYPICAL SECTION

N.T.S.

Proposed Typical Section

7' 2" new sidewalk On-street parking 2.5' x 6' planters for trees 37'± curb to curb

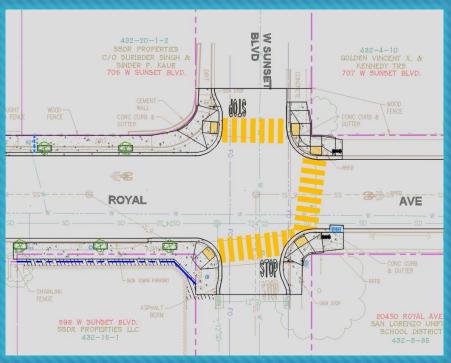
From W. A Street to W. Sunset Boulevard

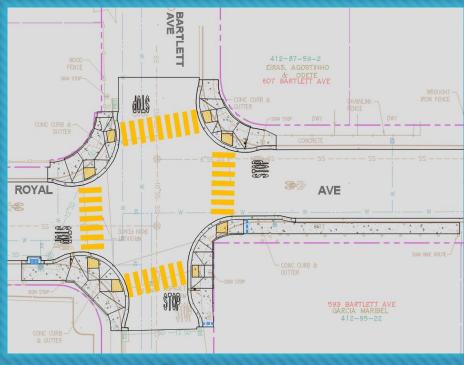


Proposed Layout

7' 2" sidewalk on-street parking Street trees 37'± curb to curb

Bulb-outs at W. Sunset Boulevard and Bartlett Avenue





At W. Sunset Boulevard

At Bartlett Avenue

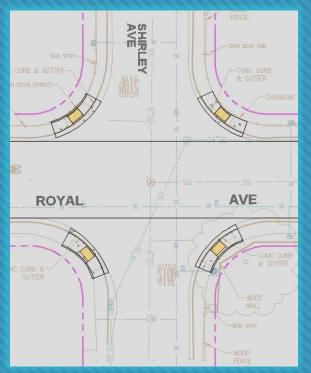
Proposed Layout

New bulb-outs

New pedestrian ramps

New continental cross walks

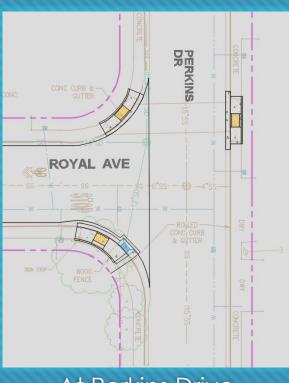
Replace Existing Pedestrian Ramps



At Shirley Avenue



At Solano Drive



At Perkins Drive

Proposed Layout

Replace existing pedestrian ramps

Adjust existing drop inlets

Schedule

- Permits to Enter
- Construction
 - Approximately three months duration
 - Summer of 2022

