

399 Elmhurst Street • Hayward, CA 94544-1307 • (510) 670-5480 • www.acpwa.org

UNINCORPORATED ALAMEDA COUNTY BICYCLE AND PEDESTRIAN ADVISORY COMMITTEE Meeting Agenda

Thursday December 23, 2021, 6:00 p.m.

In observance of the Shelter-in-Place, this is a virtual meeting using the "Zoom Webinar" platform. Members of the Public wanting to attend this meeting and speak on an agenda item can find out how to do so by referencing to Alameda County Public Works Agency's teleconferencing guidelines posted on-line at:

https://www.acpwa.org/programs-services/transportation/bike.page

At the noticed date and time listed above, the Zoom Webinar is accessible at this web address: https://us06web.zoom.us/j/81832122600

By phone only: (669) 900-6833 **Webinar ID#** 81832122600

ADA accommodation is available upon request by calling: (510) 605-6632.

- 1. Call to Order
- 2. Roll Call

3. Public Comment

Any member of the public may address the committee including providing suggestions for consideration on future agenda items.

4. Consent Items

a) Approve Action Minutes for BPAC Meeting on September 23, 2021

5. Presentations

- a) Michael Williams, Hayward Area Recreation Center San Lorenzo Creekway Trail Project
- b) Rick Yeung, ACPWA, Traffic Engineer Crow Canyon Road Resurfacing & Safety Improvement Project Update

6. Future Agenda Topics

7. Adjournment

Next Meeting – Thursday, March 24, 2022

399 Elmhurst Street • Hayward, CA 94544-1307 • (510) 670-5480 • www.acpwa.org

UNINCORPORATED ALAMEDA COUNTY BICYCLE AND PEDESTRIAN ADVISORY COMMITTEE Action Minutes

Thursday, September 23, 2021

1. Call to Order

2. Roll Call

Present: Sharon Bohoman, Chonita Chew, Bruce Dughi, Daniel Leary, Rebecca Stanek, Cindy Torres, Niki Wente, Kathryn Vo, Michael C. Williams

Absent: Parvin Ahmadi, Rachel Factor, Carmen Lopez, Aaron Salas, Matt Wayne

Public Works Staff Present: Daniel Woldesenbet (Director), Rick Yeung (Traffic Engineer), Amber Lo (Supervising Civil Engineer), Halimah Anderson (Public Information Specialist)

Comment was received from Committee Members Rebecca Stanek, Kathryn Vo, and Bruce Dughi.

Public comment was received from Roy Taylor of Castro Valley.

3. Consent Items

a. Approve Action Minutes for BPAC Meeting on March 25, 2021. ACTION: It was Motion/Second (Daniel Leary/Chonita Chew) to approve the Action Minutes from March with a correction to the attendee list and addition of public comment. VOTE: (5 For/ 3 Against / 2 Abstain / 4 Absent)

ACTION: It was Motion/Second (Bruce Dughi/Cindy Torres) made a motion to approve the meeting minutes with the addition of more detail on the discussion items. (3 For/ 6 Against / 1 Abstain / 4 Absent)

4. Presentations

a. Transportation Funding Update

Comment was received from Committee Members Cindy Torres and Rebecca Stanek.

Public Comment was received from Dave Campbell, Tyler, CHP Officer Dan Jacowitz, and Roy Taylor.

b. Meekland Avenue Sidewalk Project Update

Comment was received from Committee Members Daniel Leary, Kathryn Vo, Bruce Dughi, Rebecca Stanek, Sharon Bohoman, Cindy Torres, and Michael Williams.

Public Comment was received from Dave Campbell, Roy Taylor, and Tyler.

5. Future Agenda Topics

This item is postponed until the December meeting.

6. Adjournment

The meeting was adjourned at 7:37 p.m.

Next Meeting – Thursday, December 23, 2021

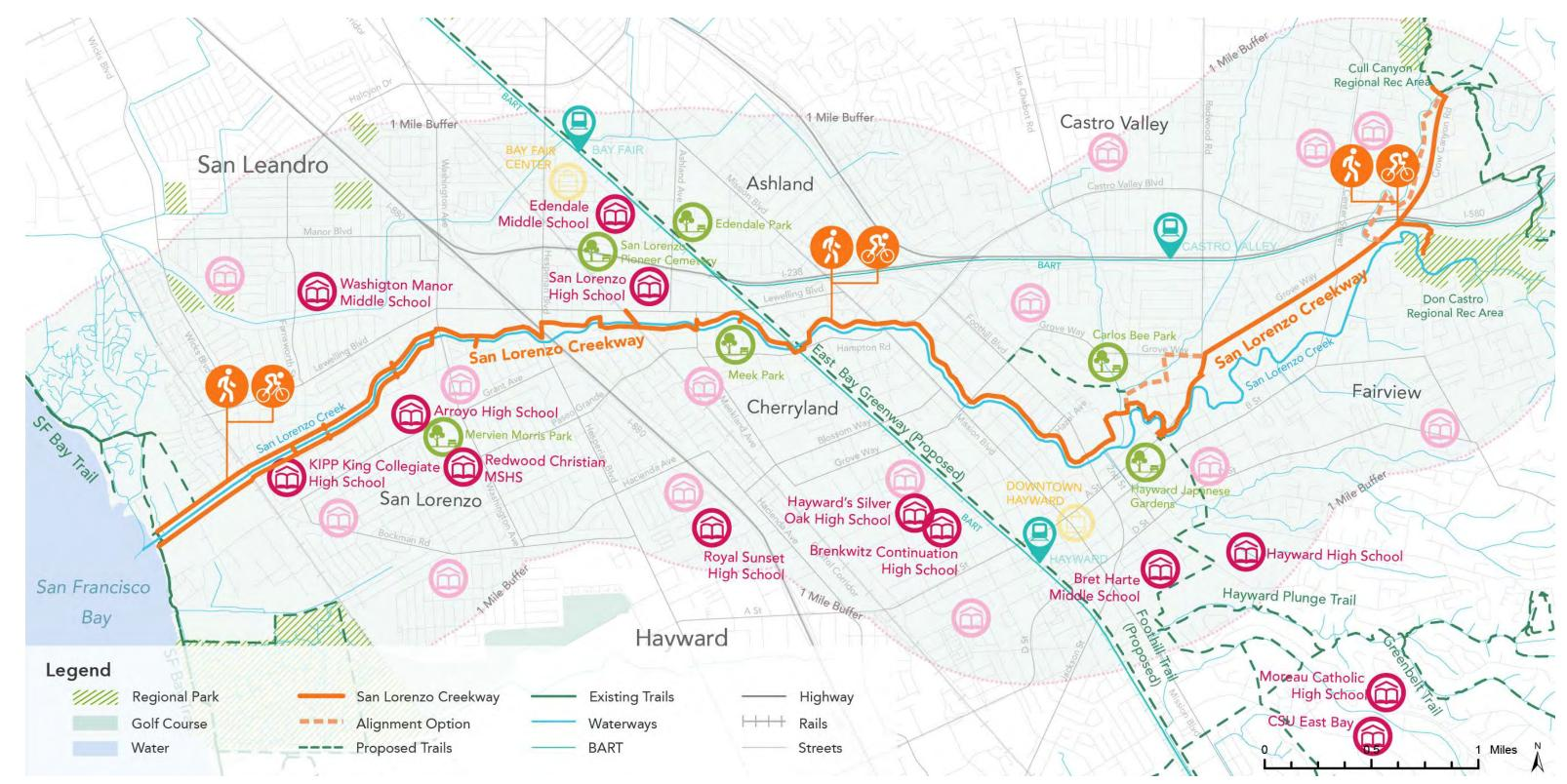


BUILDING EQUITABLE ACTIVE TRANSPORTATION IN ALAMEDA COUNTY



SAN LORENZO CREEKWAY

Building Equitable Active Transportation in Alameda County





EXISTING CONDITIONS









PROJECT & COMMUNITY TEAMS

San Lorenzo Creekway Community

HAYWARD AREA RECREATION DISTRICT – CAPITAL PLANNING

- Meghan Tiernan
- Michael Williams

ALAMEDA COUNTY PUBLIC WORKS AGENCY, & ALAMEDA COUNTY FLOOD CONTROL AND WATER CONSERVATION DISTRICT

- Daniel Woldesenbet
- Hank Ackerman

WRT – Planning and Landscape Architecture

HTA – Grant Funding Strategy and Development

& THE LIST CONTINUES TO GROW!

STAKEHOLDERS COMMITTEE

- Alison Abbors | Alameda County Planning
- Mo Sharma | City of Hayward
- Jim Wheeler | HARD Recreation
- Kathie Ready | San Lorenzo Village HOA
- Carmen Lopez | San Lorenzo Unified School District
- Cindy Torres | Cherryland Community Association
- Matt Turner | Trails Advocacy At-Large
- Tonya Covarrubias | East Bay Regional Park District
- Susie Hufstader | Bike East Bay
- Bruce King | Friends of San Lorenzo Creek
- Chris Costanzo | HARD Parks
- Deborah Cox | Assembly Member Bill Quirk, District 20
- Mark Oakman | HARD Ranger Supervisor
- Diana Maravilla | San Lorenzo Unified School District
- Joaquin Newman | REACH Ashland Youth Center
- Breann Gala | RCD Housing
- Gale Bleth | Hayward Police Department
- Rachel Paras | Alameda County Public Health
- Ernesto Sarmiento | Downtown Streets Team

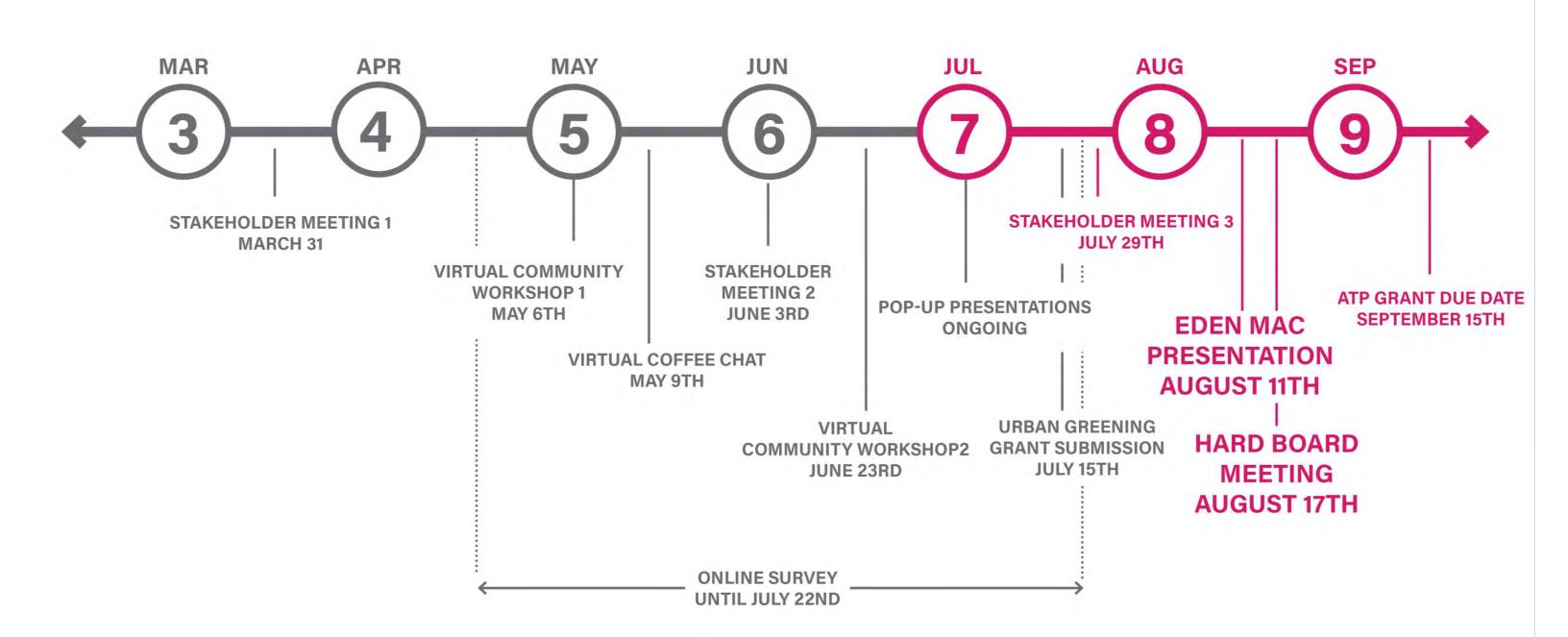






CREEKWAY PLANNING TODAY

Master Plan, Urban Greening, and ATP Grant Schedule



Active Transportation Program (ATP) cycle 5: Grant funding from the State of California that focuses on encouraging the increased use of active modes of transportation. \$100,000,000 is distributed throughout the state.








CONTINUED OUTREACH

Community Banners and Project Website





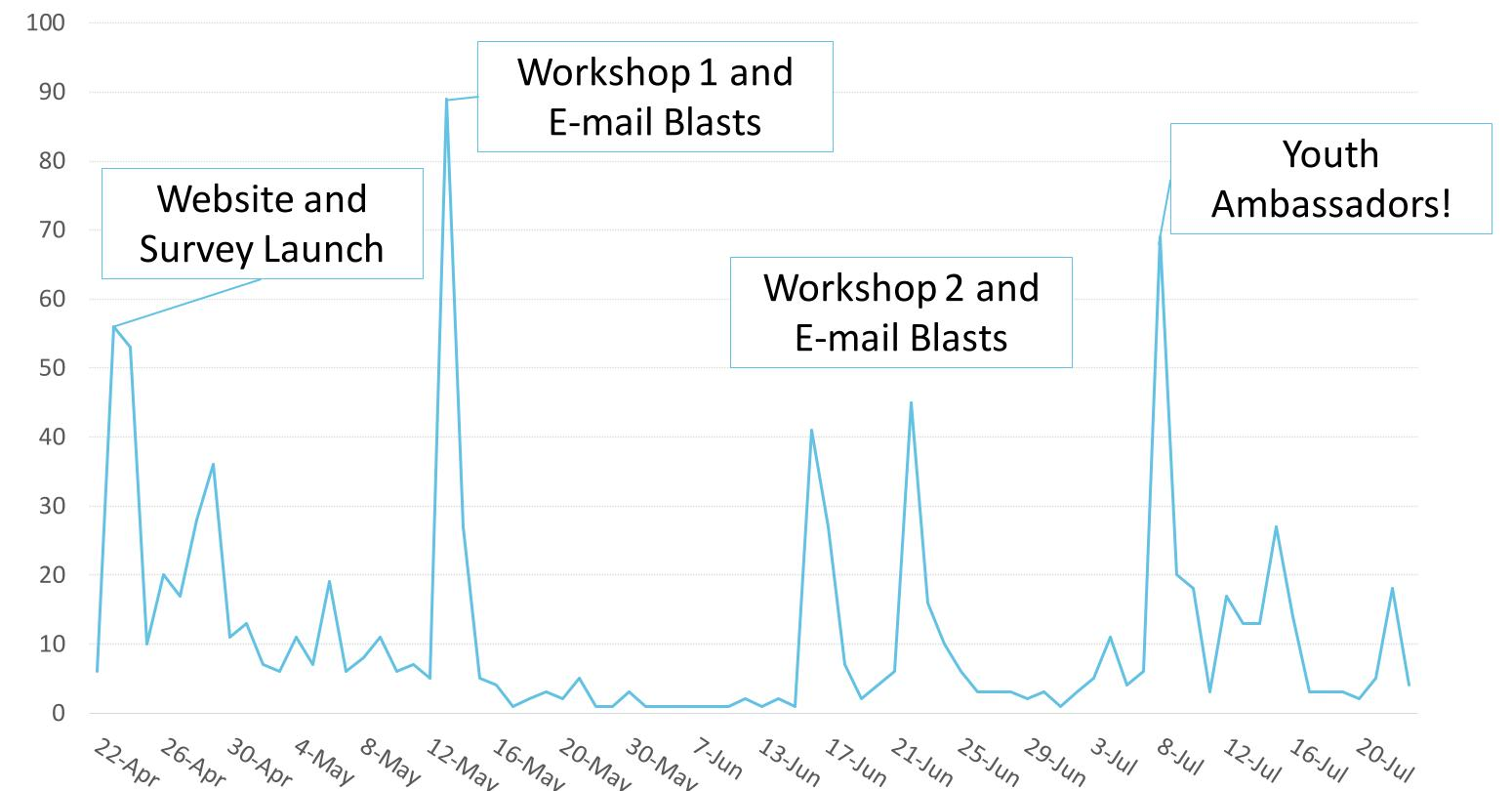
Project Website:
www.haywardrec.org/1924/San-Lorenzo-Creekway





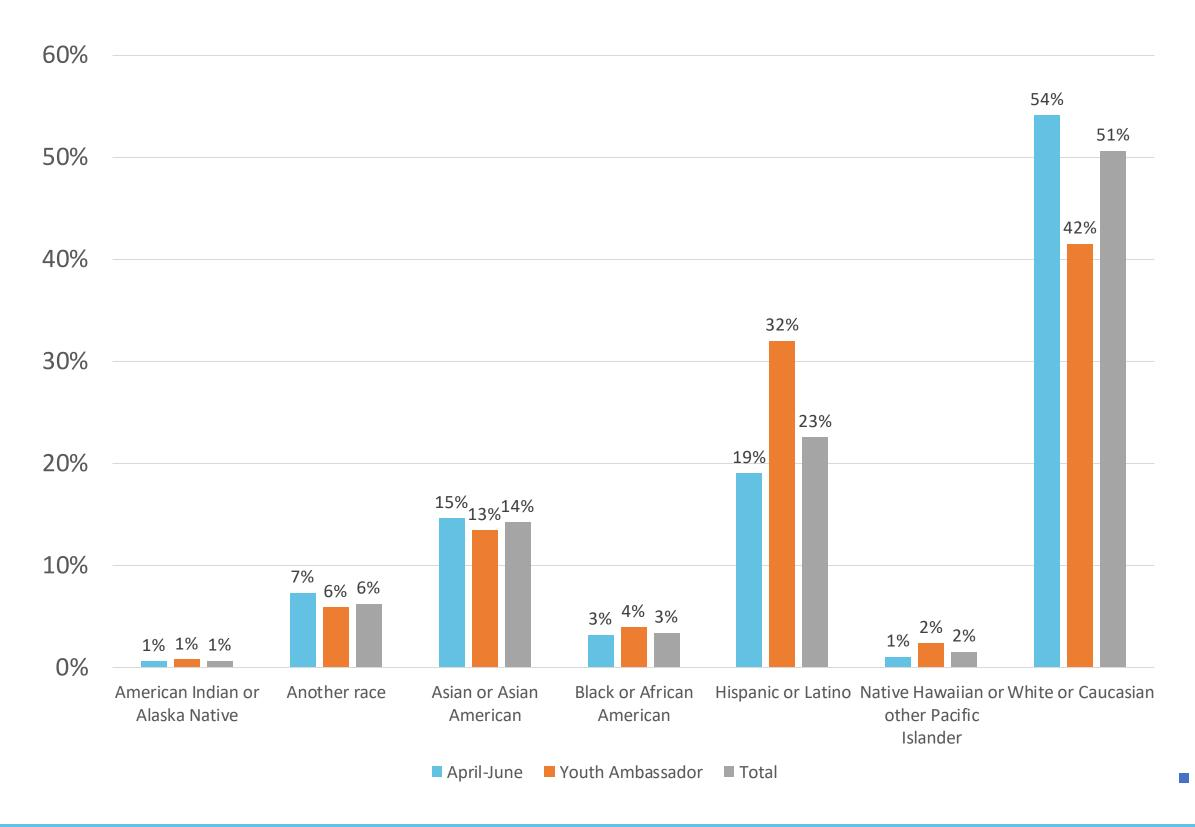
SURVEY RESULTS TIMESERIES

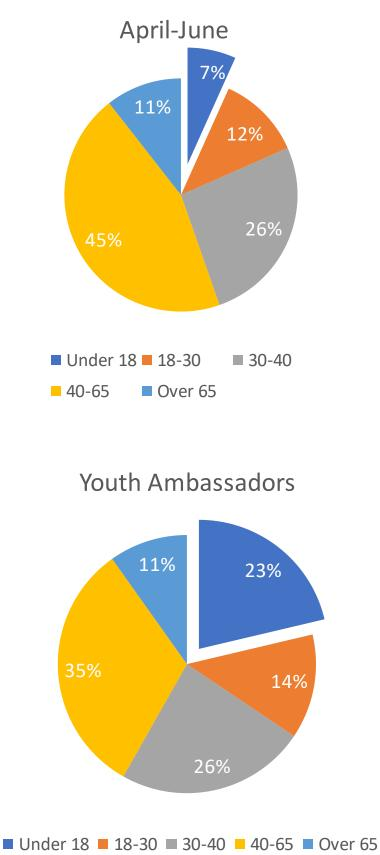
When and why did people take the survey?



FINAL SURVEY DEMOGRAPHICS

How did our demographics change over time?





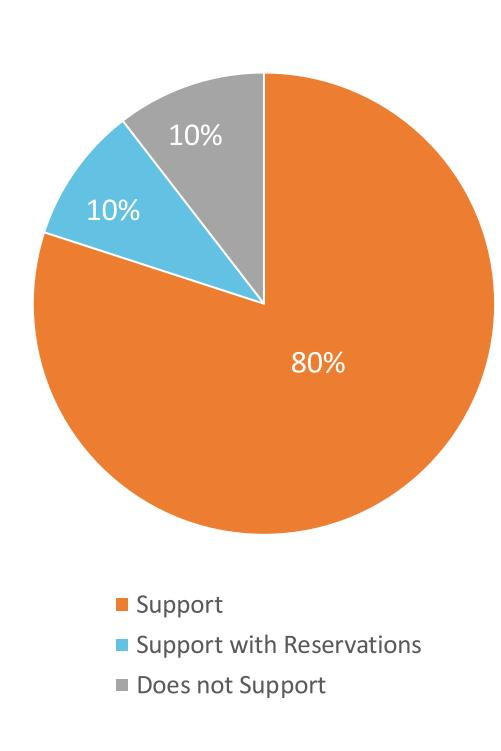






PRELIMINARY SURVEY RESULTS

HOW MUCH DO PEOPLE SUPPORT THE CREEKWAY?



"I think this would be so important for the long-term livability of this area. We need to get people out of cars and this type of car free path would be greatly beneficial. I hope it becomes a reality."

"Please do this!"

"I am really excited about this idea. I would be interested in attending public meetings about this and eventually in becoming a volunteer to help care for the creekway."

"My only concern is, as a resident that lives along this creek line, how are you going to keep folks from jumping the fence into peoples houses, or from tossing garbage over the fences?"

"As homeowners, we need answers to these and more questions when it comes to public safety. Please don't invite more problems into our backyards!"







PUBLIC COMMENTS & UPDATES TO THE PLAN

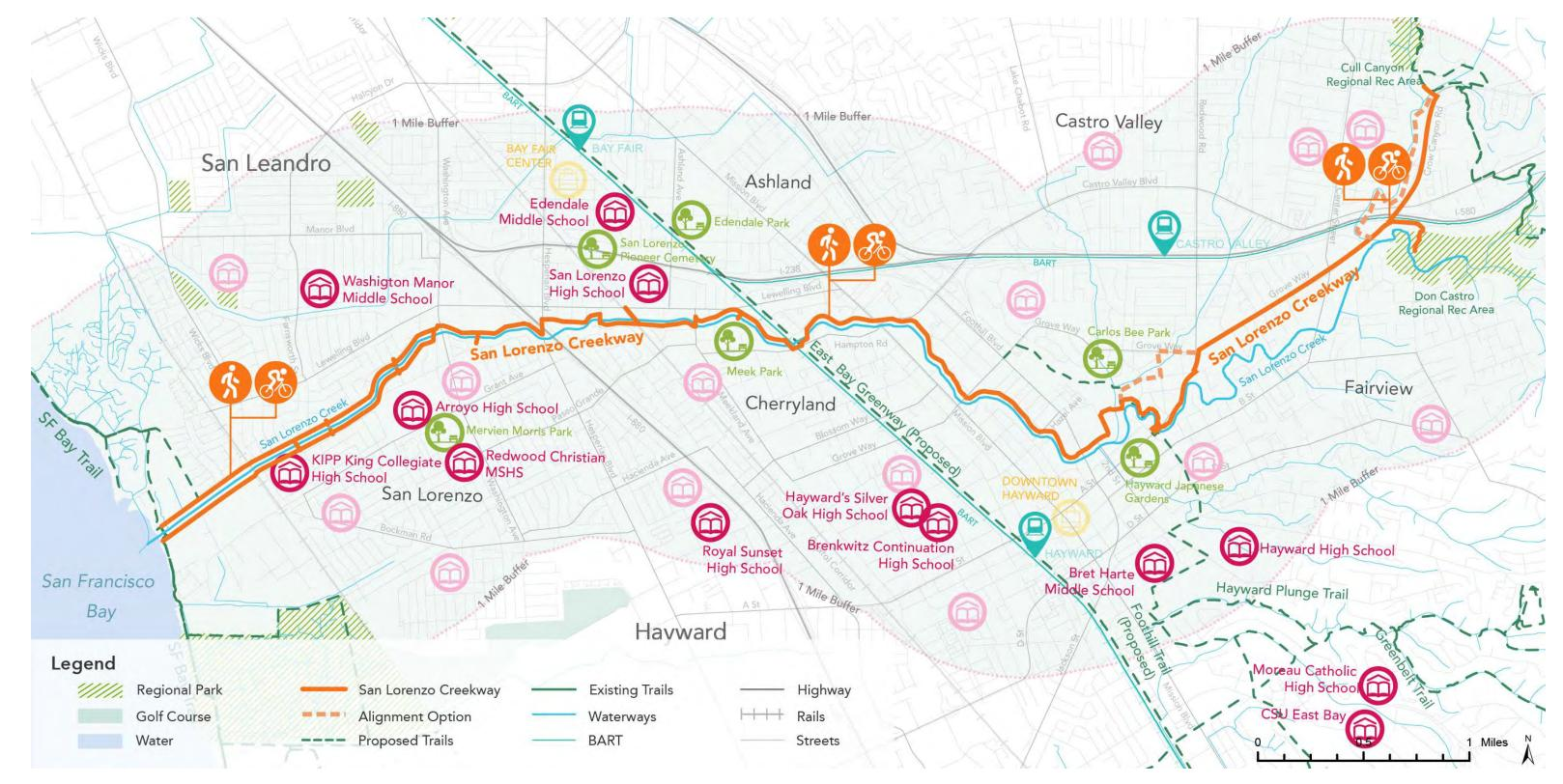
Revisions to the San Lorenzo Creekway Master Plan informed by Public Comment and Board Review

- Expanded the access to green space goal to include the promotion of environmental stewardship
- Refined plans to emphasize potential for tree planting along the Creekway and acknowledge creek setbacks
- Expanded emphasis on Public Art and Wayfinding and its importance related to placemaking and public safety
- Expanded Definitions of Amenity Zones in the Master Plan
- Added Overview of Partnership Strategy



SAN LORENZO CREEKWAY VISION & GOALS

Building Equitable Active Transportation in Alameda County







SAN LORENZO CREEKWAY VISION & GOALS

Building Equitable Active Transportation in Alameda County



Benefit Communities in Need

The Creekway should ensure that disadvantaged communities fully share in the benefits of the program.



Increase Walking and Biking

The Creekway should increase the proportion of trips accomplished by walking and biking in the area, especially among students.



Reduce Greenhouse Gas Emissions

The Creekway should advance the active transportation efforts to achieve greenhouse gas reduction goals as established pursuant to SB375 and SB 391.



Increase **Public Health**

The Creekway should enhance public The Creekway should be driven by a health, through programs including, but not limited to, projects eligible for involving inclusive interaction and Safe Routes to School Program funding



Prioritize Public Participation

two-way public participation process listening.



Maintain Access to Flood Control **Structures**

ACFCD requires that access to the flood control channel is maintained.



Foster Community Identity

The Creekway to help to establish and foster a cohesive community identity for this area.



Maintain and Improve Public Safety

The Creekway will seek to increase public safety in this area by using a mixture of programs and design.



Improve Pedestrian and Bicycle Safety

The Creekway should reduce the number, rate, or risk of pedestrian and bicyclist fatalities and injuries.



Provide Access to Green Space and Promote Environmental Stewardship

The Creekway should provide access to existing and proposed open and green space and promote environmental stewardship and sustainable behavior.







WHAT DID WE HEAR FROM THE COMMUNITY?

Key Themes











PUBLIC SAFETY

- Major neighbor concern related to public safety along the trail
- Potential for community partners and ambassador programs to make it safe

BIKE SAFETY

- Need for more Low-Stress Bike Facilities
- Concerns about speeding bikes
- Need for welldesigned safe crossings

PUBLIC ART

- Involve local artists and community groups
- Mural programs
- Interpretation opportunities
- Major plaza opportunities

CONNECTIONS

- East-West Access to Bay Trail and regional parks, jobs, public transit, shops
- Safe Routes to School & Bike Share Program
- North-South Access between communities

ECOLOGY

- Incorporate Indigenous people and youth
- Creek setbacks in natural areas
- Pollinators- Bee
 Friendly, Bee Inspired







VISION

Artist Renderings







VISION

Artist Renderings

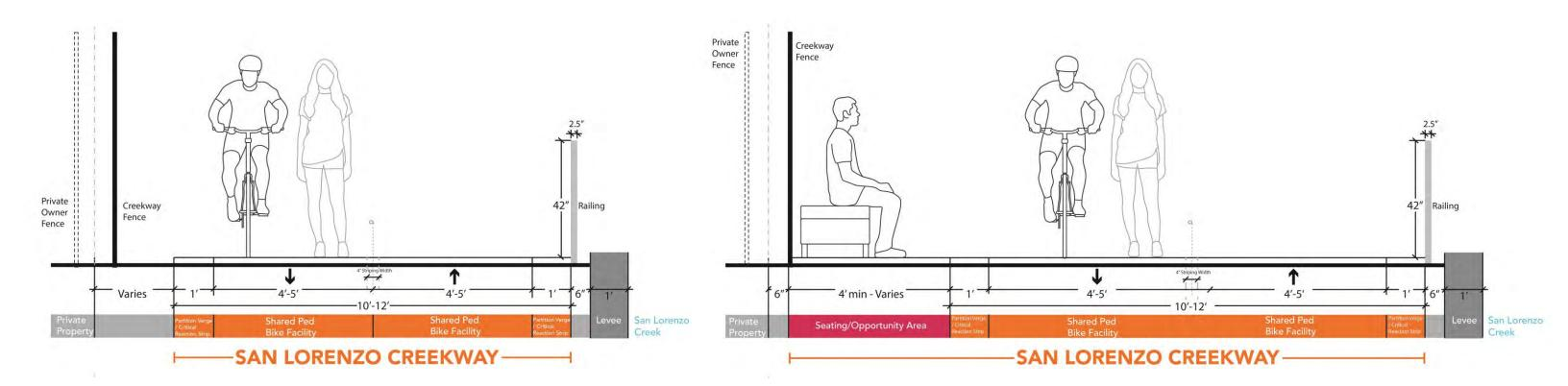






DETAILED CREEKWAY SECTIONS

SHARED USE - PREFERRED OPTION



TYPICAL 12' CREEKWAY ROW

TYPICAL 16' CREEKWAY ROW

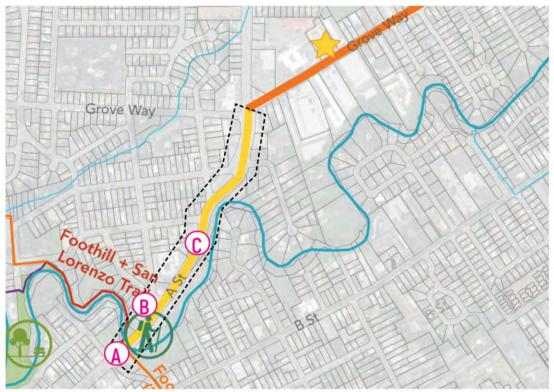
Source: Groot, Rik de. Design Manual for Bicycle Traffic. CROW, 2016.





CREEK SETBACKS & TREE PLANTING OPPORTUNITIES

San Lorenzo Creekway at A Street



A Street Segment:

A. 4th and A St Intersection

B. Proposed Ruby Junction Amenity Space and upgrades to Ruby Street intersection

C. Proposed Buffered Bike Lane on both sides of A Street

LEGEND



Wayfinding Signage



Water Fountain



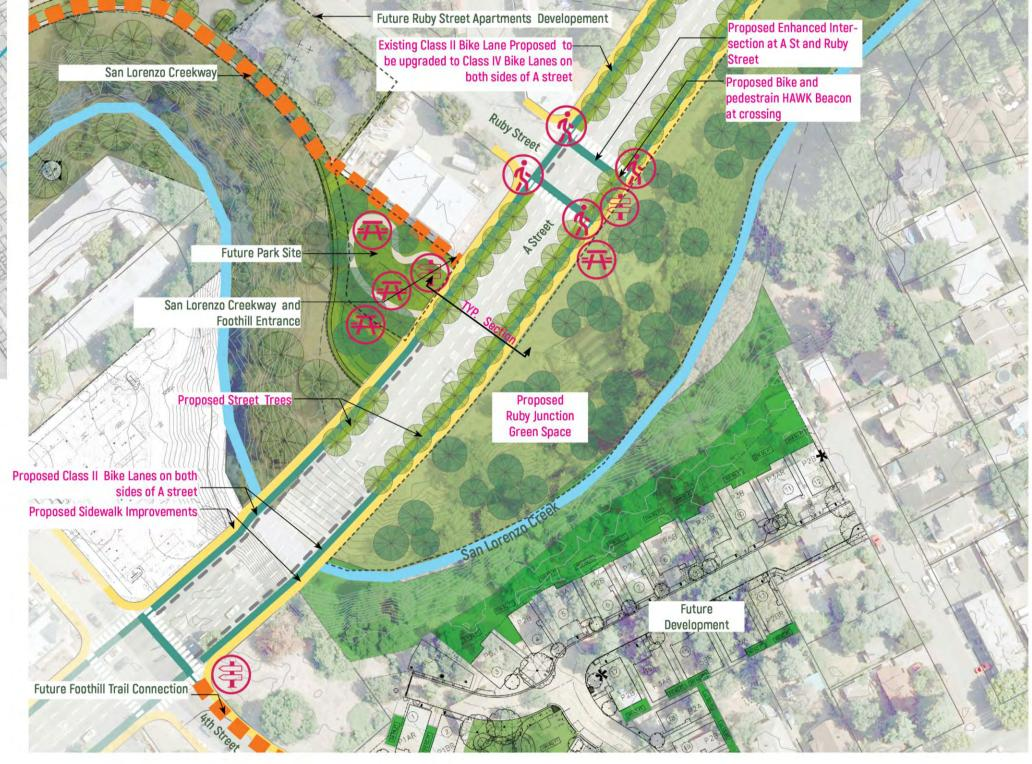
Bench



Pedestrian Beacon



Bike Rack



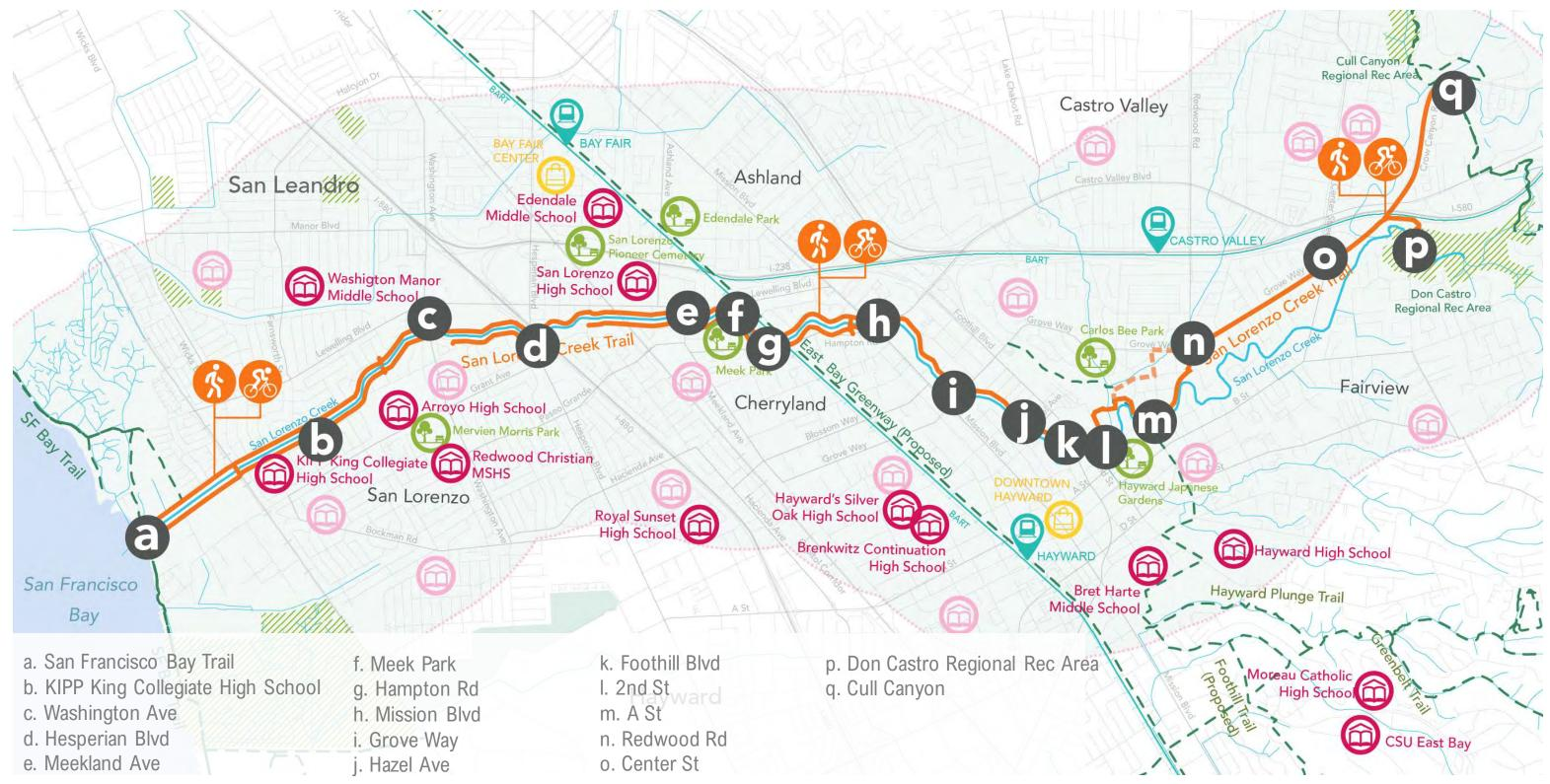






CREEKWAY CONNECTIONS

Entrances & Destinations

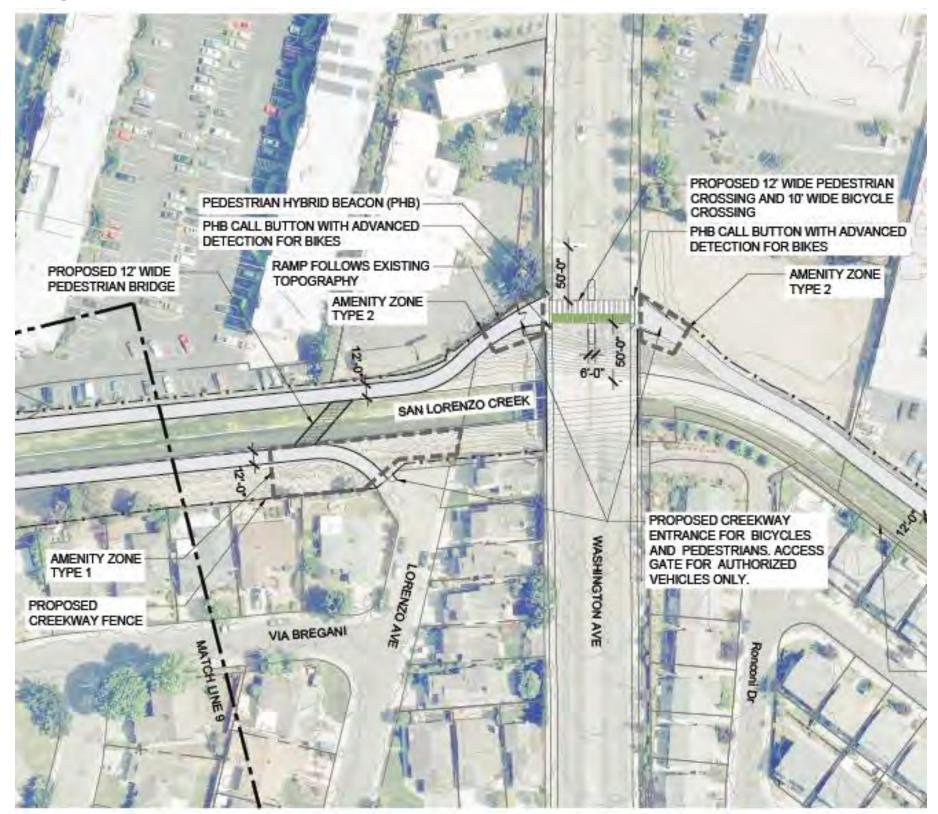






WASHINGTON AVENUE CROSSING

Proposed - Midblock Bike HAWK Beacon





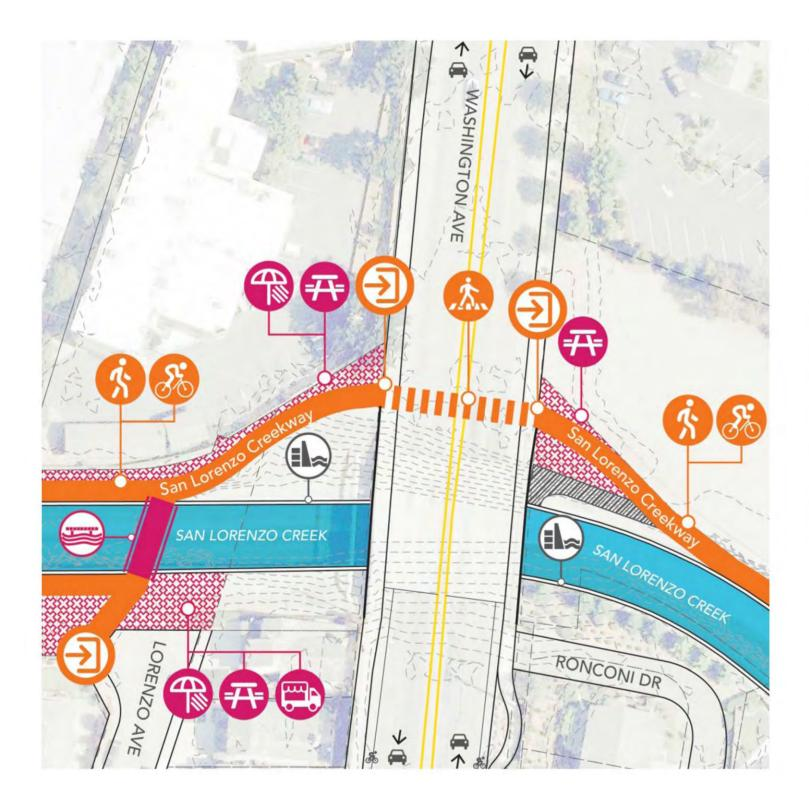
BIKE HAWK treatment in Tucson AZ





WASHINGTON AVENUE CROSSING

Proposed - Midblock Bike HAWK Beacon





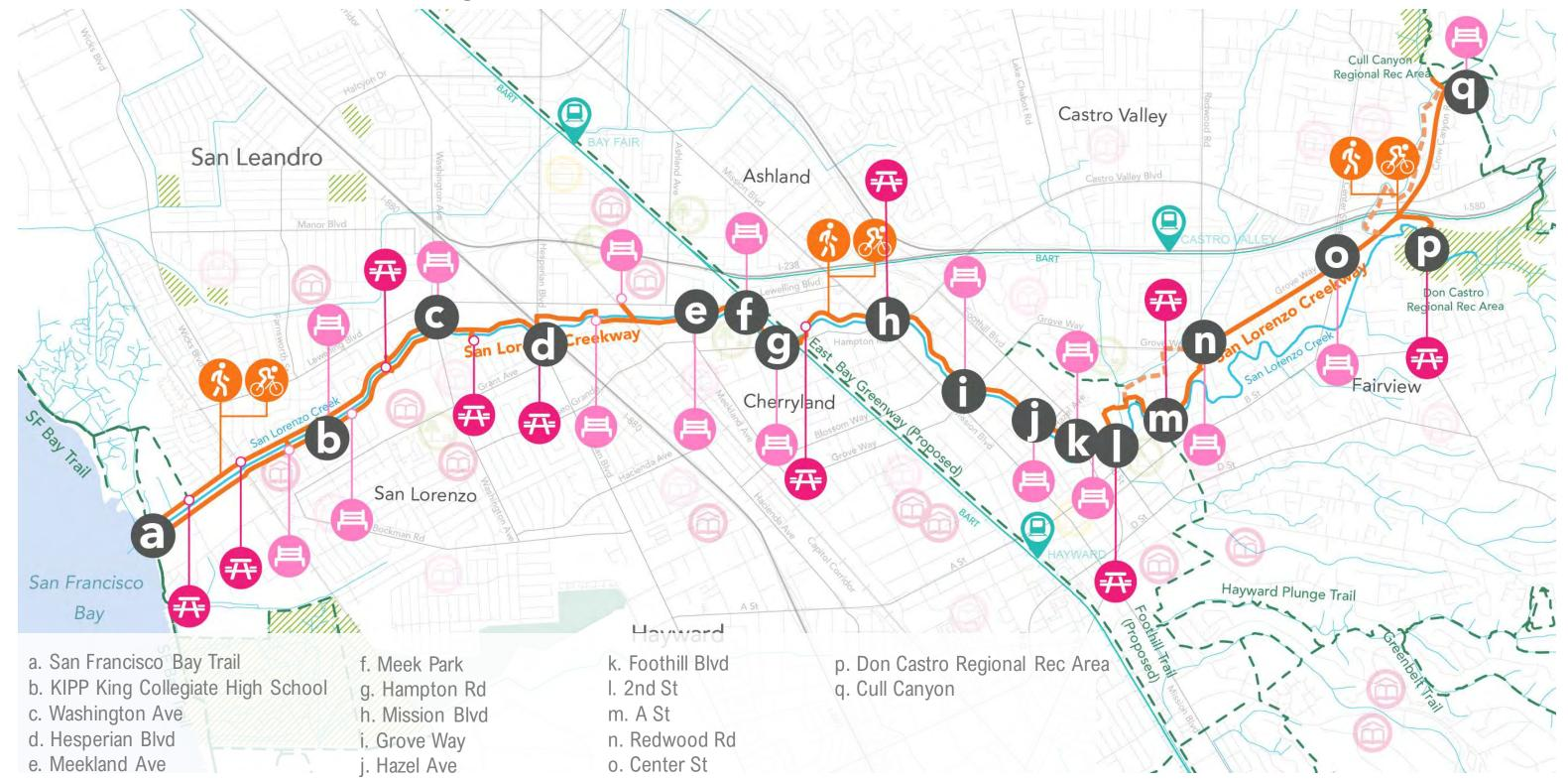
Existing Conditions at Washington Ave





CREEKWAY AMENITY ZONES

Entrances & Destinations + Amenity Zones







CREEKWAY AMENITY ZONE ELEMENTS

Amenity Zone Elements



- 1. Seating with Creek Views
- 2. Hand Railing
- 3. Privacy Fencing
- 4. Pedestrian Bridge
- 5. Wayfinding and Interpretive Signage
- 6. Ground Wayfinding
- 7. Public Art Mural





CREEKWAY PARTNERSHIP STRATEGY

PARTNERS

Partners	Trail Development	Maintenance Safety	Education	Ecological Restoration	Social Services
HARD	(\$)				
City of Hayward	(\$) (\$)				
Alameda County	(\$) (\$)				
Alameda County Flood Control District					
School Districts					
Social Service Providers	**********************		×*************************************	*************************	
Developers and HOAs	(\$)		*******************************		
Local Community Groups	(1) (3) (3) (4) (4) (4) (4) (4) (4) (4) (4) (4) (4				
Advocacy Groups	(3)				



PUBLIC COMMENTS & UPDATES TO THE PLAN

Revisions to the San Lorenzo Creekway Master Plan informed by Public Comment and Board Review

- Expanded the access to green space goal to include the promotion of environmental stewardship
- Refined plans to emphasize potential for tree planting along the Creekway and acknowledge creek setbacks
- Expanded emphasis on Public Art and Wayfinding and its importance related to placemaking and public safety
- Expanded Definitions of Amenity Zones in the Master Plan
- Added Overview of Partnership Strategy







BUILDING EQUITABLE ACTIVE TRANSPORTATION IN ALAMEDA COUNTY



UPDATE ON CROW CANYON ROAD RESURFACING AND SAFETY IMPROVEMENT PROJECT

Bicycle and Pedestrian Advisory Committee

Unincorporated Area of Alameda County

December 23, 2021

Rick Yeung, P.E.

Traffic Engineer

OUTLINE

- Limits & Scope of Work
- Improvements Highlights
- Schedule Outlook



PAVEMENT RESURFACING



BUFFERED BIKE LANE







PEDESTRIAN RAMP UPGRADE




SPEED FEEDBACK SIGN INSTALLATION



ENFORCEMENT PULL OUT AREA



CULVERT REPLACEMENT



SCHEDULE OUTLOOK

- Weather-driven
- Current Activity: Pedestrian Ramp
- Other Site Improvements to Follow
- Projected Completion: Summer 2022