ANITA AVENUE SIDEWALK



IMPROVEMENT PROJECT

Project Information Meeting
September 12, 2019
Castro Valley Library



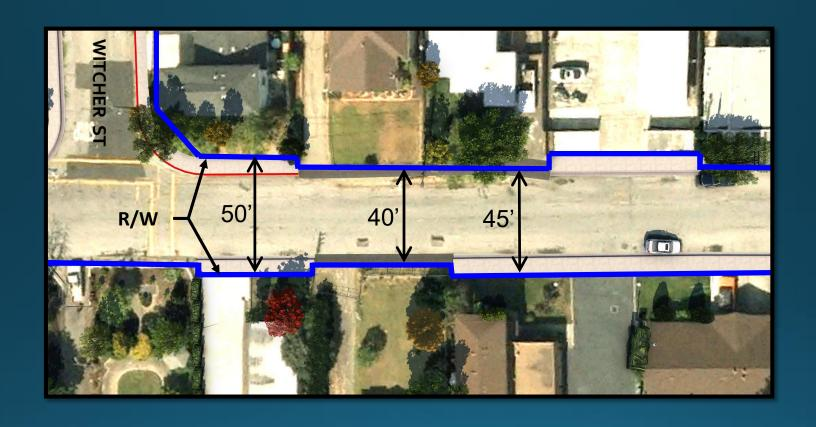


PROJECT LIMITS




Castro Valley Boulevard to Somerset Avenue

- County Right-of-Way narrower than most County Roadways
- Future Width Line
 - Established by Alameda County Ordinance Code No. 17.100.410 to provide a uniform widened frontage of properties
 - Imposed when a property is developed or improved









EXISTING CONDITIONS

Existing concrete curb, gutter and sidewalk are not continuous or aligned with one another





EXISTING CONDITIONS


Outdated or missing curb ramps





EXISTING CONDITIONS

Vehicles parking in areas where there are no curb, blocking pedestrian pathways





SAFE ROUTES TO SCHOOL ASSESSMENT

Issues & Concerns identified:

- Lack of enforcement for parking and traffic violations
- Pedestrian visibility and safety
- Sidewalk gaps

Recommendations:

- Enhance crosswalk at rear school entrance
- Close sidewalk gaps



PROJECT GOALS

- Close sidewalk gaps
- Increase Pedestrian visibility and safety by enhancing crosswalks
- Define parking areas (outside of pedestrian pathways)

PROPOSED PROJECT FEATURES

Continuous curb, gutter and sidewalk



ADA-compliant curb ramps



PROPOSED PROJECT FEATURES

Rectangular Rapid Flashing Beacon



Green Infrastructure Elements



PROPOSED PROJECT FEATURES

Street Trees



Slurry Seal Surfacing



ALTERNATIVE 1:

FILL IN THE GAPS

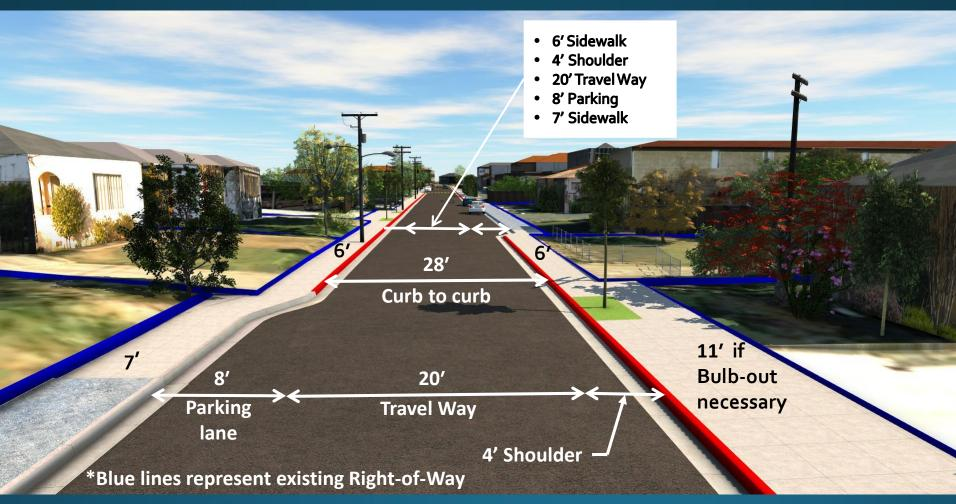
(CONSTRUCT WITHIN EXISTING RIGHT-OF-WAY)



ALTERNATIVE 1:

FILL IN THE GAPS

(CONSTRUCT WITHIN EXISTING RIGHT-OF-WAY*)





ALTERNATIVE 1 OVERVIEW

Pros:

- Provides continuous concrete curb, gutter and sidewalk
- Prevents parking in pedestrian pathways
- No additional right-of-way needed

ALTERNATIVE 1 OVERVIEW

Cons:

- Will limit on-street parking
- Roadway width will vary
- Narrower sidewalks in some areas

ALTERNATIVE 2: WIDEN ROADWAY (CONSTRUCT TO 50' FUTURE WIDTH LINE)



ALTERNATIVE 2: WIDEN ROADWAY (CONSTRUCT TO 50' FUTURE WIDTH LINE)





ALTERNATIVE 2 OVERVIEW

Pros:

- Provides continuous concrete curb, gutter and sidewalk
- Provides more consistent roadway section
- Provides on-street parking that meets current demand and keeps pedestrian pathways clear

ALTERNATIVE 2 OVERVIEW

Cons:

Requires additional right-of-way

PARKING ASSESSMENT



EXISTING CONDITIONS						
Block	Demand (based on max usage)	Capacity ¹	% Usage			
1	9	3	300%			
2	15	6	250%			
3	43	31	139%			
Totals	67	40	168%			

PARKING ASSESSMENT CONDUCTED IN SEPTEMBER 2018

¹Capacity excludes existing red curb areas and spaces where a parked vehicle would either force pedestrians to walk in the roadway or force cars to swerve to avoid the parked vehicle.

THESE ARE NOT PARKING SPACES









PARKING COMPARISON



		ALTERNATIVE 1: FILL IN GAPS		ALTERNATIVE 2: WIDEN ROADWAY	
Block	Demand (based on usage)	Capacity*	Meets Current Demand?	Capacity*	Meets Current Demand?
1	9	4	NO	14	YES
2	15	3	NO	20	YES
3	43	29	NO	50	YES
Totals	67	36		84	

*Approximate based on preliminary design concept

ALTERNATIVE SUMMARY



¹Except where it is necessary to construct a bulb-out due to shallow building setbacks

³50% of the properties (32 parcels) will need to widen to the Future Width Line



²Except at existing red curb locations

NEXT STEPS

Present to Castro Valley Municipal Advisory Council (CVMAC)

❖Tentative Schedule FALL 2020 SUMMER 2022

START R/W PROCESS CONSTRUCTION

PROJECT UPDATES

❖ How to Reach Us:

- Call: (510) 670-6550
- Email: info@acpwa.org
- Website: www.acpwa.org
 - Enter "Anita" in the search bar
- E-Subscribe to project Updates



