Community Meeting will begin at 6:30 pm

















METROPOLITAN TRANSPORTATION COMMISSION


March 11, 2021

Tonight's Agenda

- 1. Meeting Logistics 6:30 PM Katy Hussein
- 2. Welcome Supervisor Richard Valle
- 3. Introduction Ruben Izon
- 4. Background of Trail Planning Robert Stevens
- 5. Trail Design Update Mike Vidra
- 6. Next Steps Robert Stevens
- 7. Questions and Comments 7:00 PM Katy Hussein
- **8. Adjourn –** 7:30 PM

SIGN LANGUAGE INTERPRETATION IS AVAILABLE FOR THIS MEETING PLEASE "PIN" ASL INTERPRETER <u>GENEVEVE ESSE</u> TO YOUR SCREEN.

Please complete our sign-in sheet using the link in the Zoom chat section.





Background of Trail Planning



California Trails



California Trails



Trail Considerations

Natural Resources



Wooded Terrain





Red Legged Frog

Cultural/ Historical



Charlie Chaplin's The Tramp (1915)



Niles Aqueduct, Secret Sidewalk



Native Americans



Vallejo Mill



Transcontinental Railroad

Recreational



Niles Canyon Railway



Roll and Stroll

Trail Considerations

- Steep topography
- Geotechnical hazards
- Private ownership of some segments
- Human factors complicate the trail's development









Previous Outreach

- ✓ October 14, 2014 Community Meeting #1 in Sunol
- ✓ November 2014 Stakeholder Field Walk
- ✓ January 27, 2015 Community Meeting #2
- ✓ April 14, 2015 Fremont City Council Meeting
- ✓ May 12, 2015 Union City Council Meeting
- ✓ June 18, 2015 Community Meeting #3
- ✓ October 11, 2015 Niles Canyon Stroll and Roll
- ✓ September 30, 2017 Niles Canyon Stroll and Roll
- ✓ September 22, 2019 Niles Canyon Stroll and Roll
- ✓ **2020** Technical and Community Advisory Groups




Niles Canyon Stroll and Roll



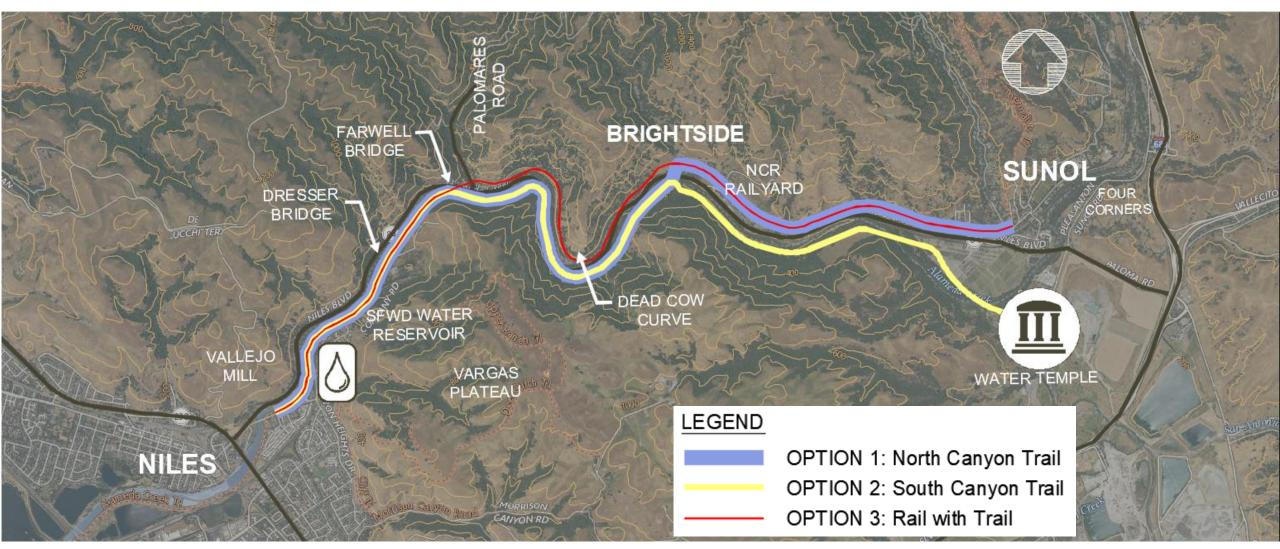
Stakeholder Field Walk

Trail Goals

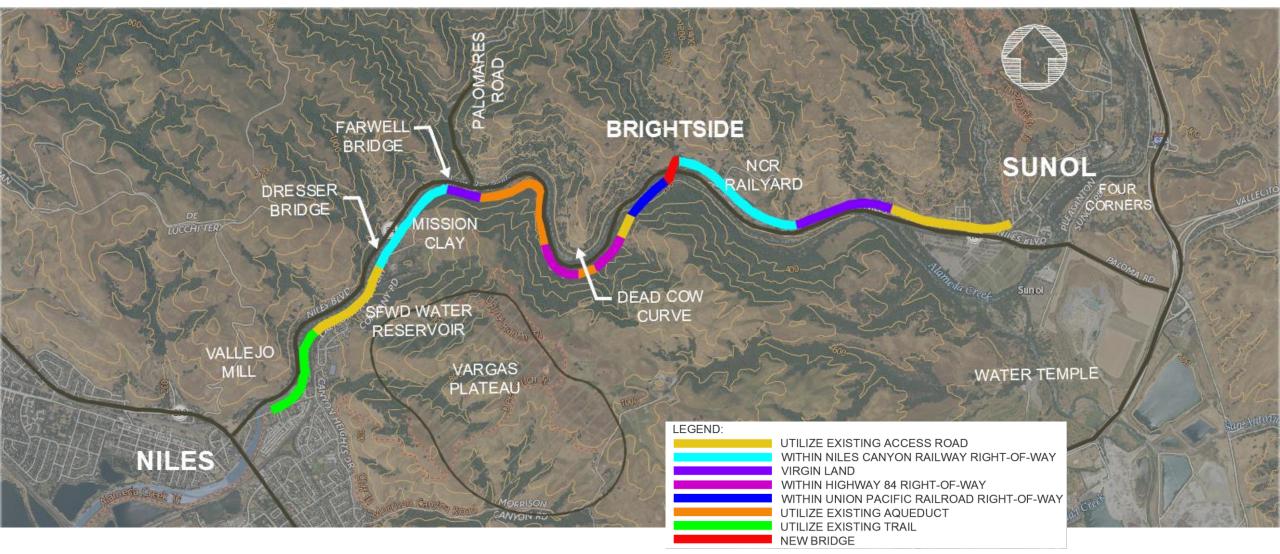
- Establish a safe and functional class 1 trail.
- Minimize impacts to environmental resources.
- **Enhance** or maintain stakeholder access to infrastructure.
- Develop trail alignments with a realistic cost that can be implemented in a reasonable time frame.
- Identify and preserve the historic water and rail infrastructure within Niles Canyon.




Trail Options



Trail Options



Trail Public Documents



EXPANDING REGIONAL TRAIL CONNECTIVITY IN NILES CANYON

Alameda County, California

Project Study Report

Project Sponsors

East Bay Regional Park District Suzanne Wilson 2950 Peralta Oaks Court Oakland, CA 94605-0381

San Francisco Water Power Sewer Neal Fujita and Carla Schultheis 525 Golden Gate Avenue San Francisco, CA 94102 Alameda County Public Works Agency Arthur G. Carrera, PE, TE 399 Elmhurst Street Hayward, CA 94544


Alameda County Water District Doug Chun 43885 S Grimmer Boulevard Fremont, CA 94538

Prepared by

BKF Engineers Robert Stevens, PE, Michael Vidra, PE, and Danielle Klein, EIT 300 Frank Ogawa Plaza, Suite 380 Oakland, CA 94612

April 2017

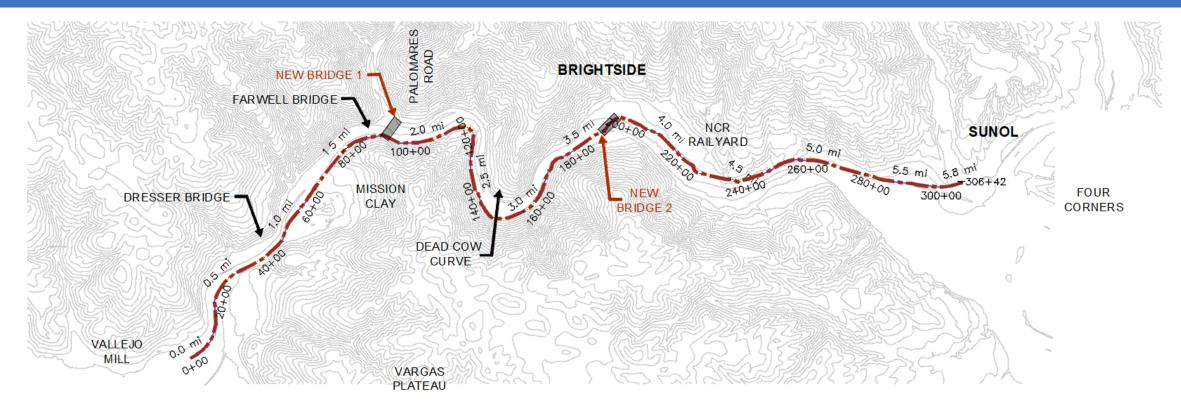
www.nilescanyontrail.org

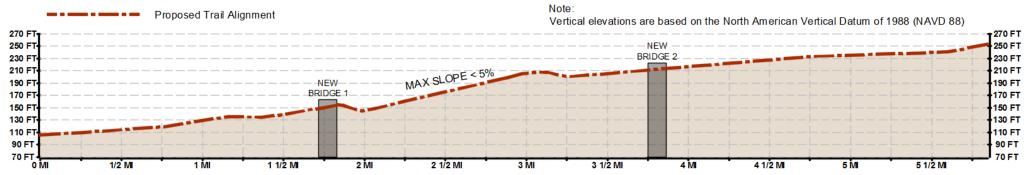


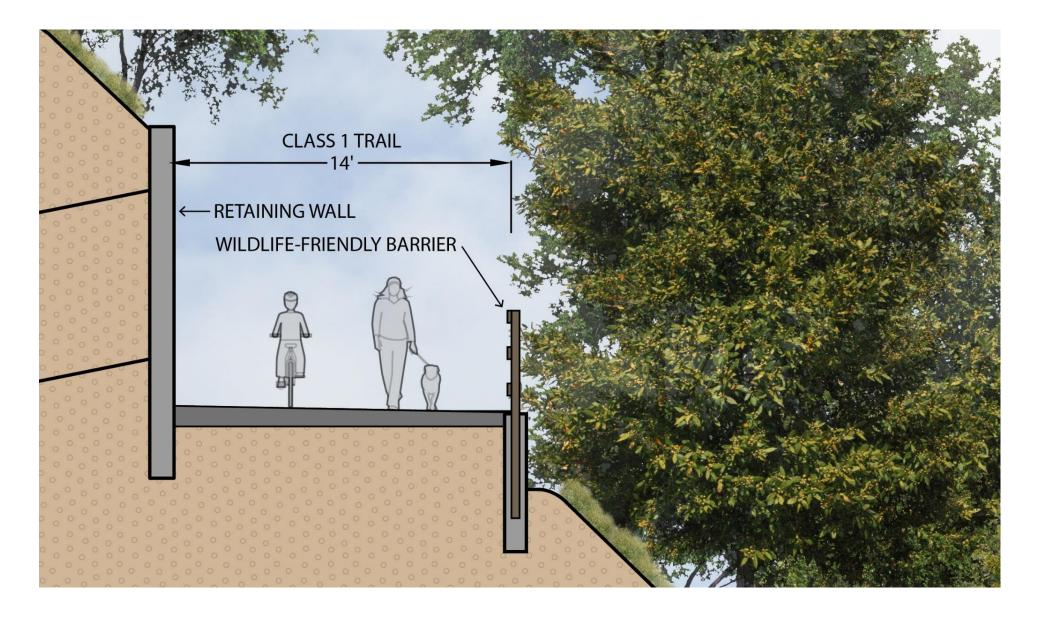
Poll Questions

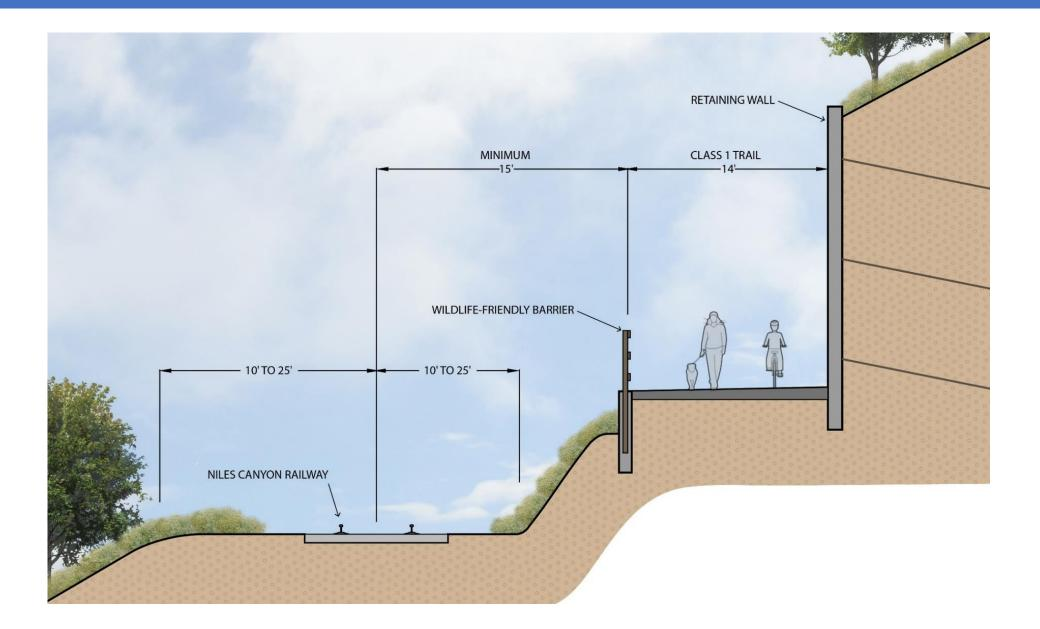


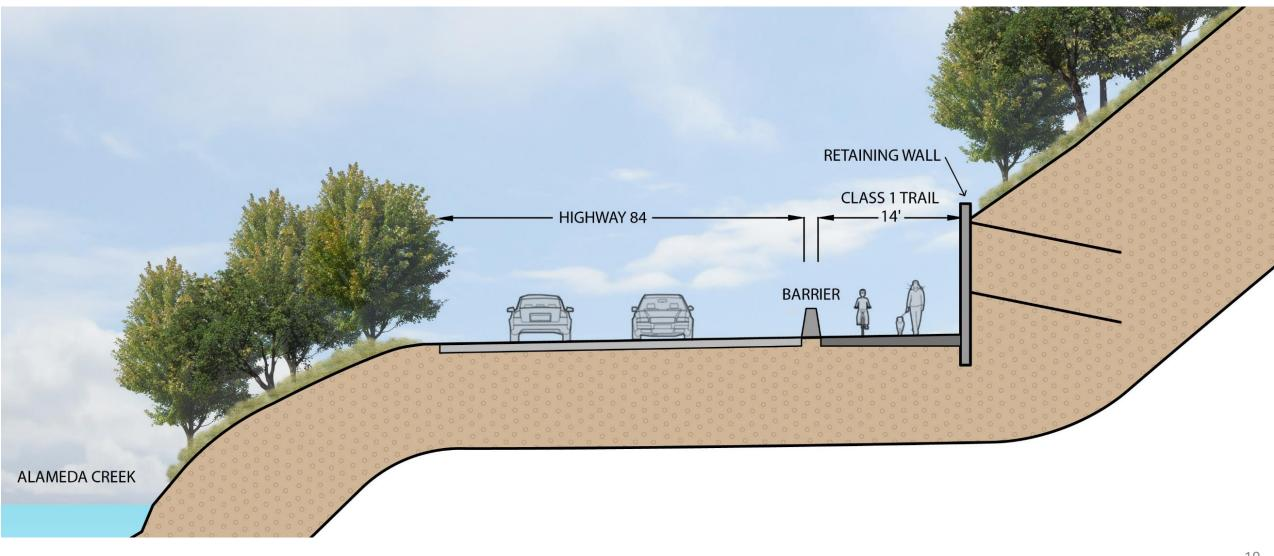
Design Update
















Sunol Aqueduct trail access





Trail access along Union Pacific Railroad's right of way





Trail access along Union Pacific Railroad's right of way



Pedestrian and Bicycle Bridge

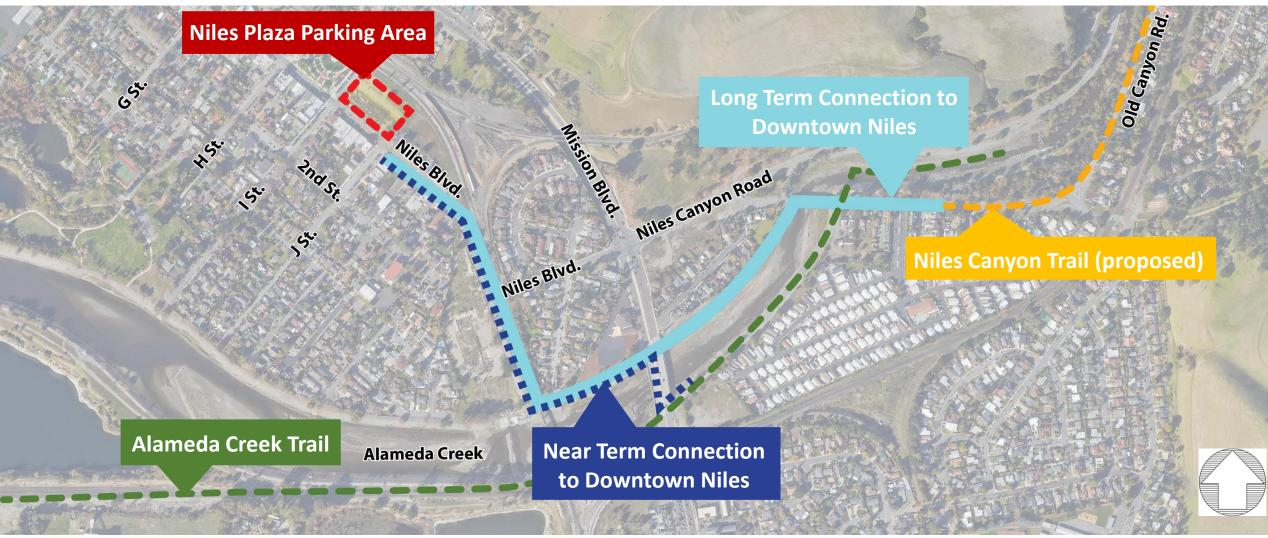


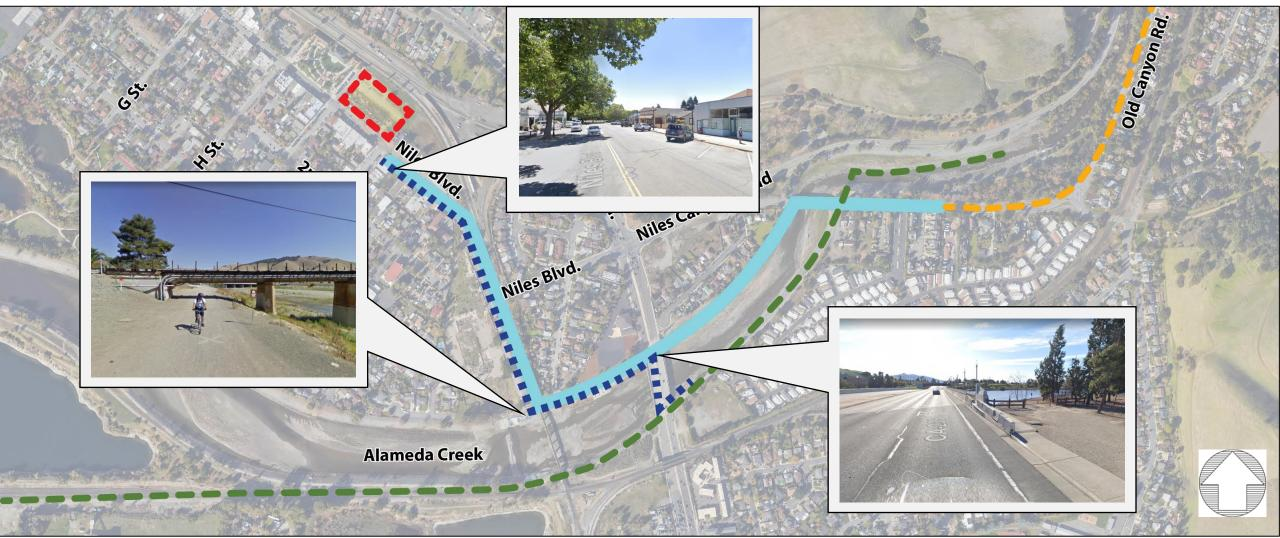
Pedestrian and Bicycle Bridge

The trail will need to provide visitor parking. Currently, the plan proposes linking to parking at the following locations:

- **1** The existing Niles Plaza parking facility.
- 2 Parking at the existing Alameda Creek Staging Area.
- A new parking area at Palomares Road.
- A Parking at the future EBRPD Tyler Staging Area













Class 1 Trail Alameda Creek

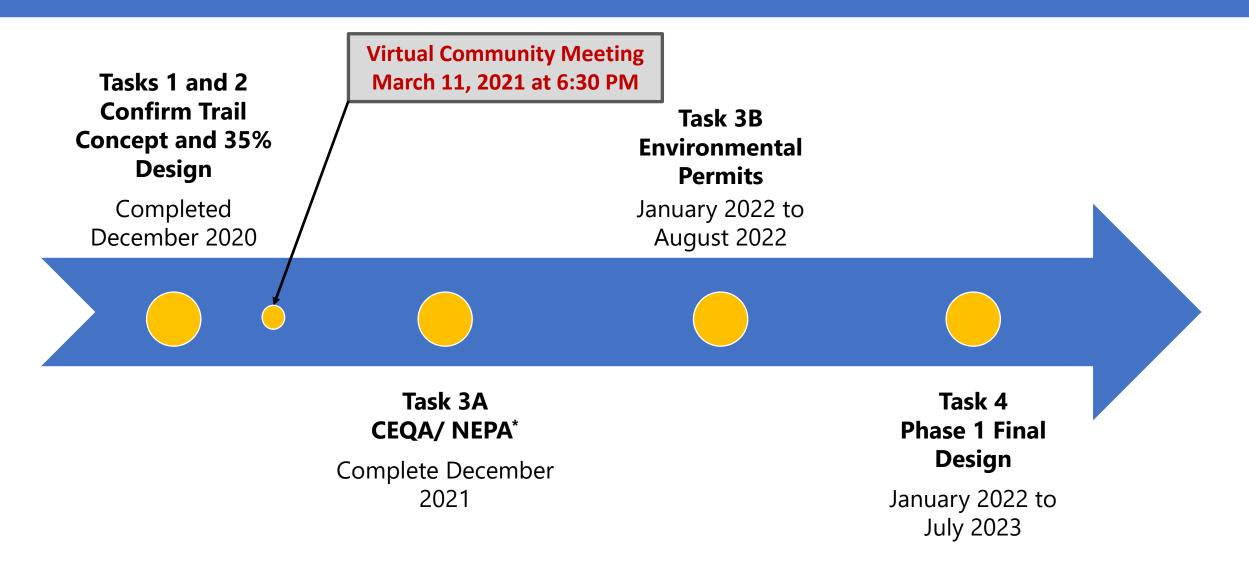
Class IV S. Niles Boulevard

Class III – Bike Boulevard Downtown Niles



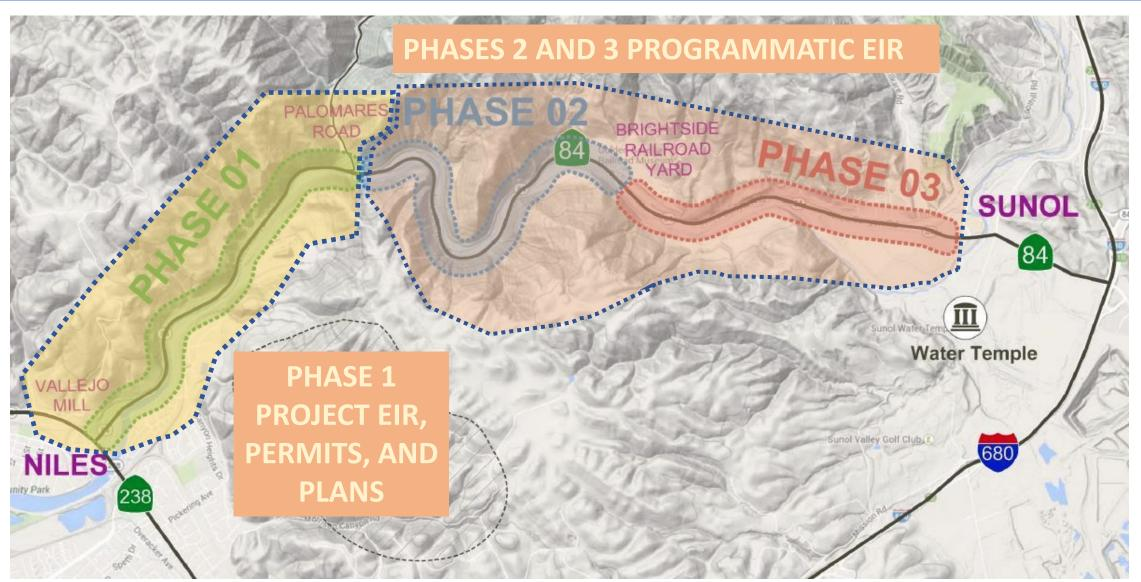
Next Steps

Project Schedule



* If Federal Funds Available

Trail Development Process





Questions and Comments

Comment Process

Tonight's format for comment and questions.


- 1. To ask a questions verbally:
 - a. In Zoom, please use the raise your hand option in Zoom,
 - b. On the phone press *9. You will get a notification to unmute when it's your turn. Press *6 so you can speak.
- 2. In addition, please use the comment feature in Zoom to write in your comment.

You can also add comments in the sign-in sheet using the link in the Zoom chat section.



We will be limiting comments to 1 minute to allow everyone's participation and complete the discussion by 7:30 PM.

Project Updates



The Alameda County Public Works Agency and its project partners, including the Cities of Fremont and Union City, as well as the East Bay Regional Park District, San Francisco Public Utilities Commission, and the Alameda County Water District, are planning a new trail that links the Niles District in Fremont and the unincorporated community of Sunol

NILES CANYON TRAIL

FACT SHEET

Please provide feedback by March 26, 2021

Please complete our sign-in sheet using the link in the Zoom chat section.

Website: www.nilescanyontrail.org Email: info@nilescanyontrail.org

REQUEST SERVICES PROGRAMS & SERVICES PERMITS & INSPECTIONS

SEARCH